## GeoRadar Division GPR site testing in Rovereto with Hi-MOD system





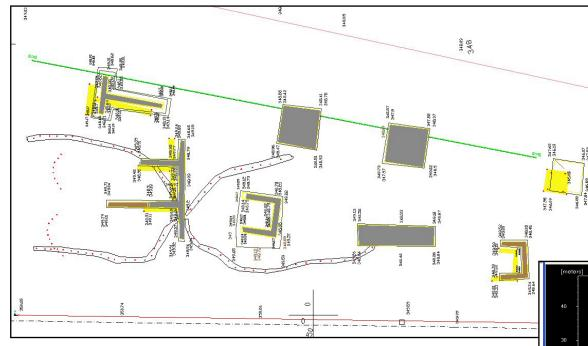
July 2009

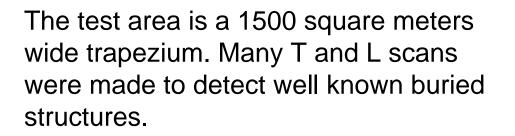
All rights reserved to IDS

**GeoRadar Division** 

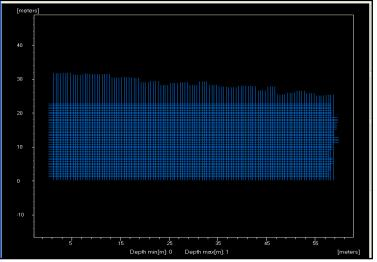
**GPR for Archeology and Cultural Heritage** 

#### **Testing Rovereto Field**





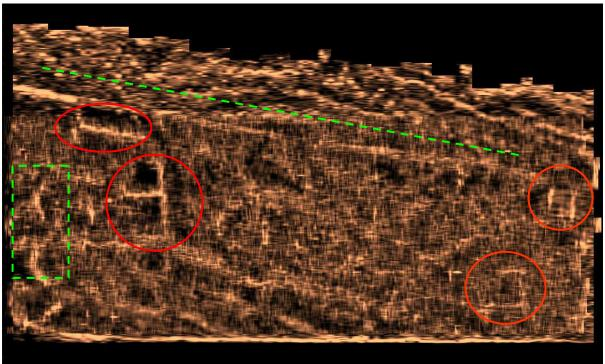






All rights reserved to IDS

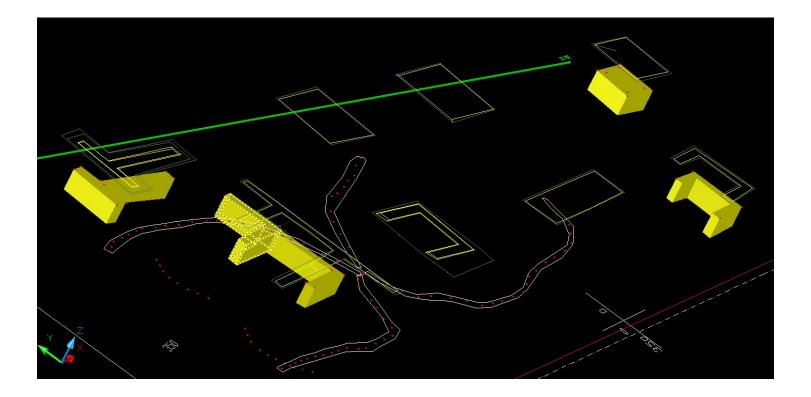
### **GPR Tomography Results**



Depth: 0,7m. Looking at the tomography we easily detect some of the hidden targets (red circles). The green line represents an unsignaled pipe while the green box shows a couple of strong reflections of unknown origin. The final step of the survey is mapping our discoveries using a CAD interface.



### **GPR Tomography Results**



The final step of the survey is mapping our discoveries using a CAD interface.

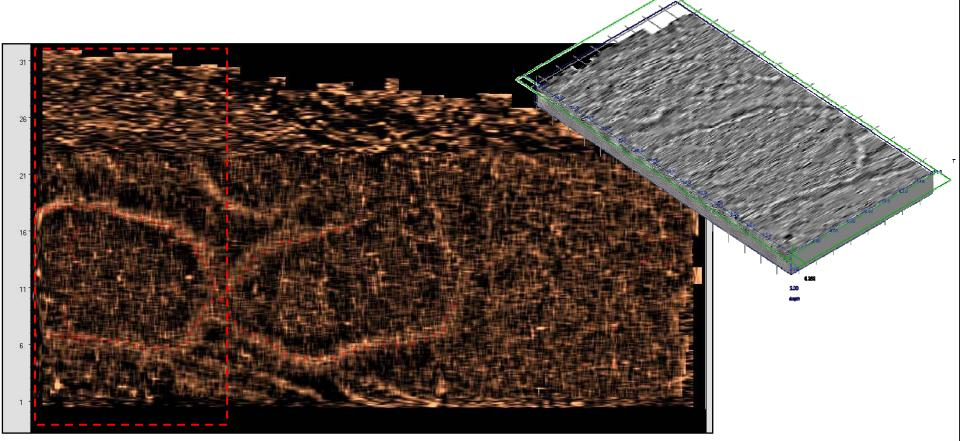


July 2009

All rights reserved to IDS



#### GPR Tomography Results Bonus Feature



# Depth: 0,3 m. An X-shaped pattern. It can be interpreted as some sort of biological track.

July 2009

All rights reserved to IDS

IDS INGEGNERIA DEI SISTEMI