

Topo-Hydrographic Airborne Laser Scanner with Online Waveform Processing

- excellently suited for combined land and hydrographic airborne survey
- high-accuracy ranging based on echo digitization and online waveform processing with multiple target capability
- high spatial resolution due to laser repetition rate up to 520 kHz, high scanning speed up to 200 scanlines/ second and a wide field of view up to 60°
- compact, rugged and light-weight modular configuration, compatible with standard airborne platforms.
- optional waveform data output, data accessible via RiWAVELiB
- seamless integration with other RIEGL ALS Systems and software packages

Repetitive surveying of inshore waters is becoming more and more essential to evaluate reservoir sedimentation, river degradation, water flow and water level dynamics, structure and zone variations of rivers and riparian areas. This can only be achieved in an effective way by employing high-resolution hydrographic airborne laser scanning.

The *RIEGL* VQ-820-G Topo-Hydrographic Airborne Laser Scanner is specifically designed to survey seabeds or ground of rivers or lakes. Integrated into a Complete Platform for Airborne Scanning, it can easily be installed in any type of aircraft, e.g. fixed wing or helicopter.

Laser range measurements for high resolution surveying of underwater topography, the bottom of shallow waters and riverbeds, are carried out with a narrow, visible green laser beam at 532 nm, emitted from a powerful laser source. Depending on water turbidity this particular laser wavelength allows measuring into water.

To handle target situations with complex multiple echo signals, the *RIEGL* VQ-820-G gives access to detailed target parameters by digitizing the echo signal and performing *RIEGL*'s highly developed online waveform processing.

Typical applications include

- Coastline and Shallow Water Mapping
- River Bed Profiling
- Acquiring Base Data for Flood Prevention
- Measurement for Aggradation Zones
- Habitat Mapping
- Surveying for Hydraulic Engineering
- Monitoring of Hydraulics Laboratories
- Hydro-Archaeological-Surveying



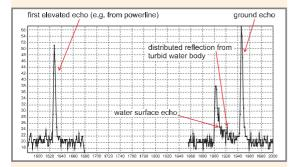
visit our website www.riegl.com

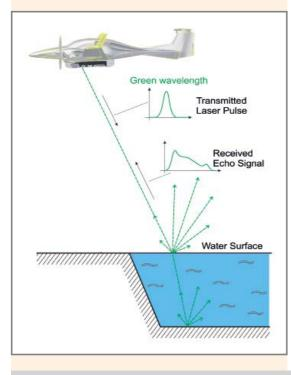
Airborne Laser Scanning

Key Features RIEGL VQ®-820-G









Design

The *RIEGL* VQ-820-G consists of an unrivalled compact and lightweight scan head connected to a powerful laser source via an armored glass fiber cable and electrical cables, allowing easy installation into existing and certified airborne scanning platforms and hatches of standard size with similar key data for Fit, Form & Function, as well as in terms of power supply requirements and weight & balance considerations - total weight is approx. 26 kg, power consumption is less than 200 W.

The scan mechanism of the VQ-820-G is based on a rotating multifacet mirror where the scan axis is tilted by about 20° with respect to the nominal flight direction, so that the angle of incidence of the laser beam to the water surface varies only by about 1° over the entire scan range of up to 60°. This results in an arc-like scan pattern on ground.

Aiming at high resolution, the laser scanner emits a narrow beam of about 1 cm diameter with a beam divergence in the range of 1 mrad. Therefore, at the nominal flight altitude of 600 m, the spatial resolution as defined by the laser beam geometry is in the range of 60 cm. High spatial resolution is also supported by an exceptionally high net measurement rate of 200,000 measurements per second.

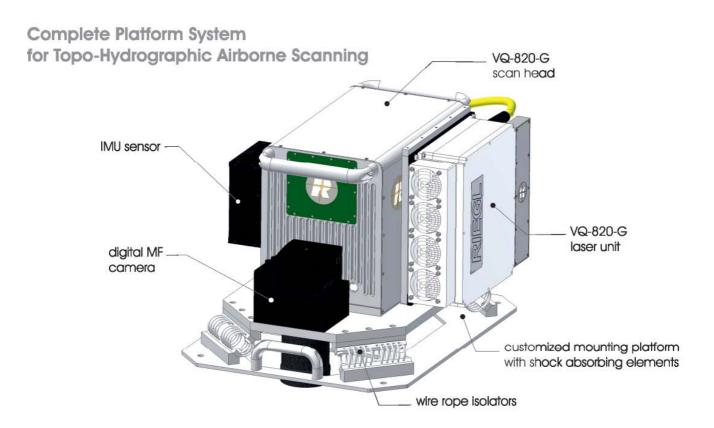
Echo Analysis

The incoming echoes are digitized at a sampling rate matched to the pulse width. The instrument is equipped with online waveform processing. Concurrently echo waveform data can be stored for full waveform post processing by means of the optional waveform data output. For each trigger event a so called sample block containing a certain number of samples before and after the trigger event is recorded.

For every target echo, the position, amplitude, and pulse deviation are determined. If the echo pulse is severely deteriorated by turbidity or multi-target returns, this will be signaled through an increased value of the scanner's pulse deviation reading and the corresponding waveform can then be analyzed with more sophisticated algorithms if requested.


Considering Refraction

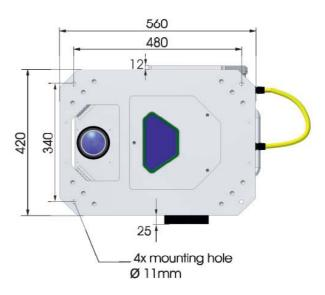
Refraction is taken into account during post processing of the data with the Hydrography AddOns available for the well known and acknowledged *RIEGL* ALS software package RIPROCESS. After georeferencing the acquired pointclouds, the water surface is determined and targets below the water surface are shifted to the correct position according to refraction (beam bending and waveform compression). The water surface can be defined as a simple plane but may also be represented by a detailed model determined from the laser scan data.



rear view

bottom view






front view




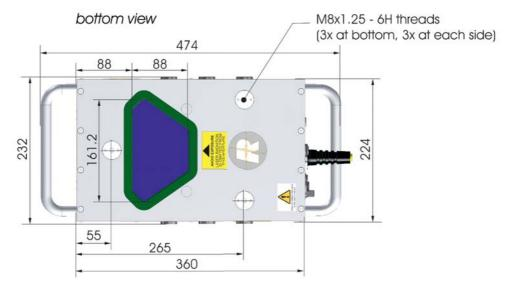
RIEGL VQ®-820-G Scan Head & Laser Unit

Scan Head

and

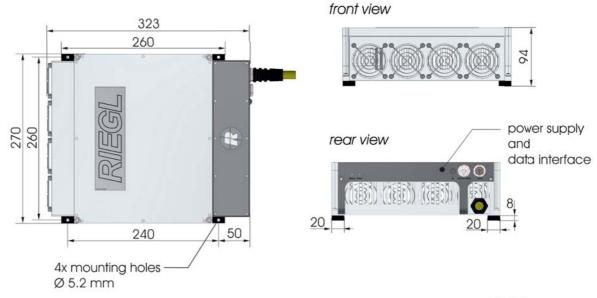






Laser Unit

side view



all dimensions in mm

Example Project RIEGL VQ®-820-G

Floodplain Area Alongside the Danube

A small floodplain area alongside the Danube in Lower Austria was chosen where several waterbodies of different size and depth are available. The waterbodies were partly covered with a thin layer of ice. At windless conditions, the water surface was perfectly flat.

VQ-820-G measurements were performed from a helicopter platform at the following parameters:


Operating altitude:	125 m AGL
Ground speed:	25 knots
Laser pulse repetition rate:	138kHz
Scanning rate:	70 lines/second
Resulting point density:	50 meas./square meter





Snapshot from a nadir-pointed video camera also showing the thin ice layer and several power lines going over the waterbody.

Perspective view of the flight strip with and without subaqueous points as well as the power lines. The point cloud of the power lines with masts gives a good impression of the very high measurement resolution.



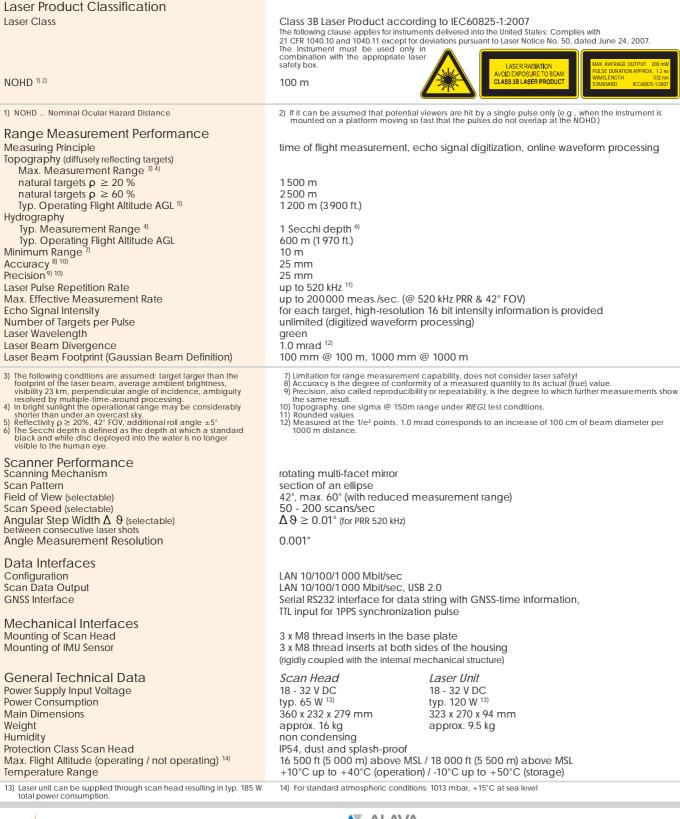
Cross section indicating targets above water level, subaqueous points, natural land targets and power lines.



Export Classification

The Topo-Hydrographic Airborne Laser Scanner VQ-820-G has been designed and developed for commercial topographic, hydrographic, and bathymetric surveying applications.

The VQ-820-G is subject to export restrictions as set up by the Wassenaar Arrangement. It is classified as dual-use good according to position number 6A8j3 of the official Dual-Use-List to be found on site http://www.wassenaar.org. Within the European Union, Council Regulation (EC) No 428/2009 implements the export restrictions of the Wassenaar Arrangement. The corresponding position number is **6A008j3**.





Edificio Antalia Albasanz, 16 28037 MADRID Tel. 91 567 97 00 Fax: 91 570 26 61



va-ing.e

Information contained herein is believed to be accurate and reliable. However, no responsibility is assumed by *RIEGL* for its use. Technical data are subject to change without notice.

www.riegl.com